## Agenda

## Planning Committee Presentation 21st August 2023





### 230411 6 Somerville Close, Eastbourne

Erection of single storey front extension

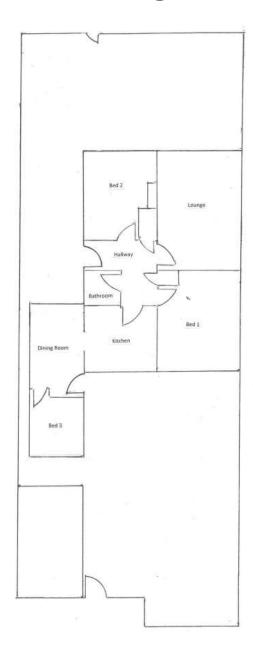
### **Application Site**

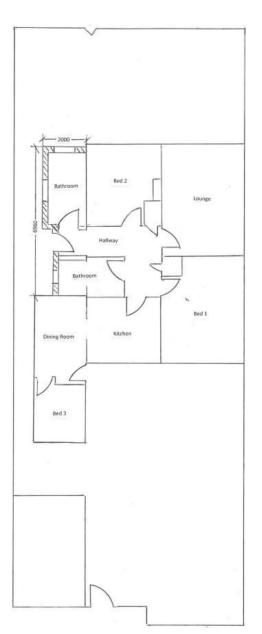


### Aerial View of Application Site

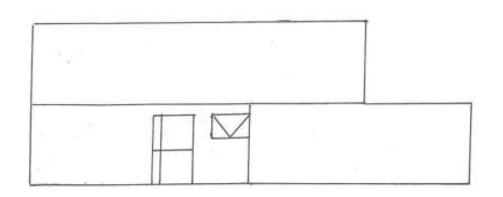


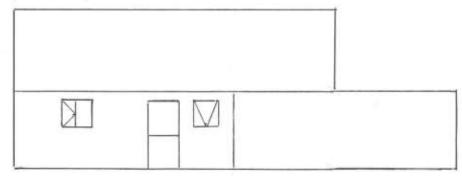
### **Existing and Proposed Floor Plans**



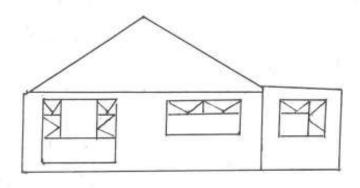


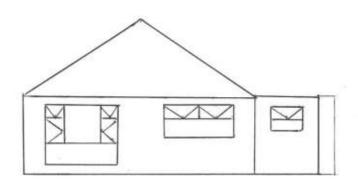
### **Existing and Proposed Elevations**





NORTH ELEVATION





# 220849 Site 7a, Pacific Drive, Eastbourne. ALDI Store Ltd.

Erection of Class E foodstore alongside access, parking, landscaping, and associated works



### Site photographs



/iew from Pacific Drive across the site towards Pevensey Bay Road.



View from Pacific Drive showing existing low scrub on the boundary.

### Site context architectural references



Typical houses adjacent to the site on Pacific House.



The Crumbles Retail Park



The Medical Centre as viewed from Pacific Drive (south)



Pacific House as viewed from Pevensey Bay Road

### Application layout drawing







### Aerial photograph



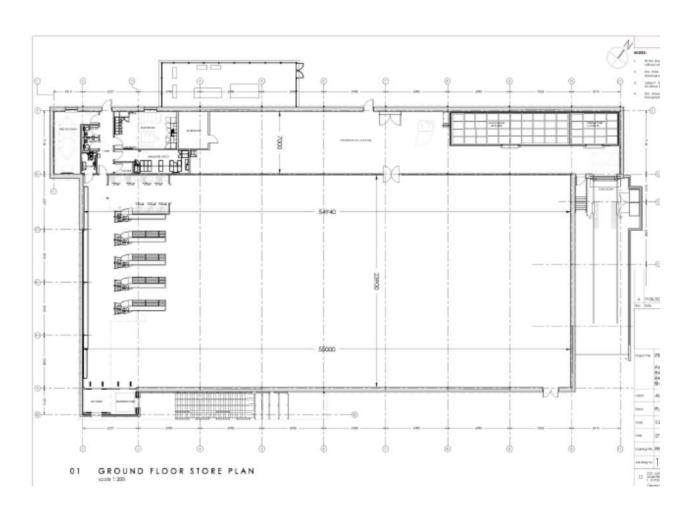
### Proposed Elevations



### Proposed Elevations.



### Floor layout











# 220850 Site 7a, Pacific Drive, Eastbourne. McCarthy & Stone Retirement Lifestyles Ltd.

Erection of apartment retirement living development (Use Class C3), access, car parking, and associated landscaping

### Aerial Photograph of the Site



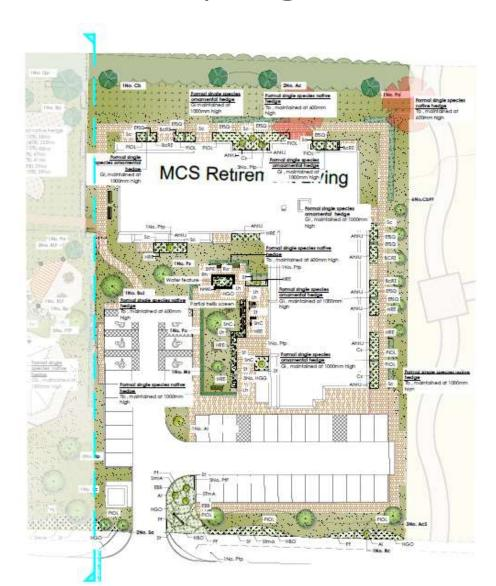
### **Application Site Drawing**



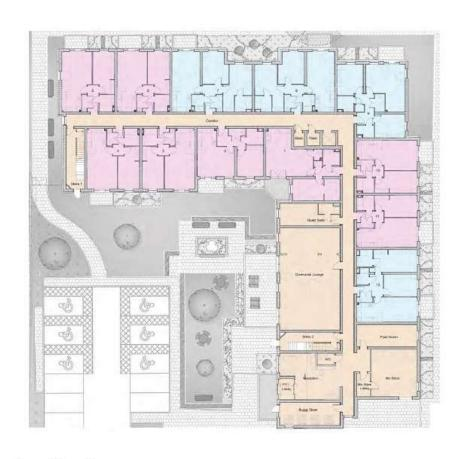
### Site Layout Drawing

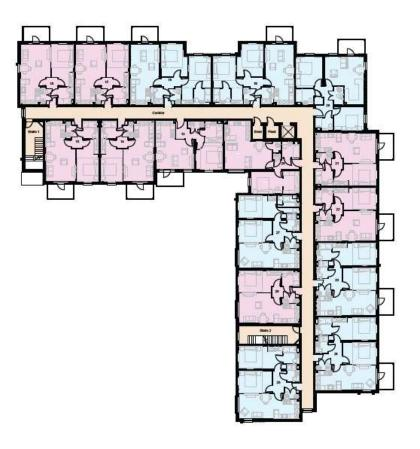


### Hard and soft landscaping



### Floor Plans Ground and First Floor





Ground Floor Plan First Floor Plan

### Proposed Floorplans Second and Third floors




Second Floor Plan

Third Floor Plan

### External Detailing





### CGI Pevensey Bay Road

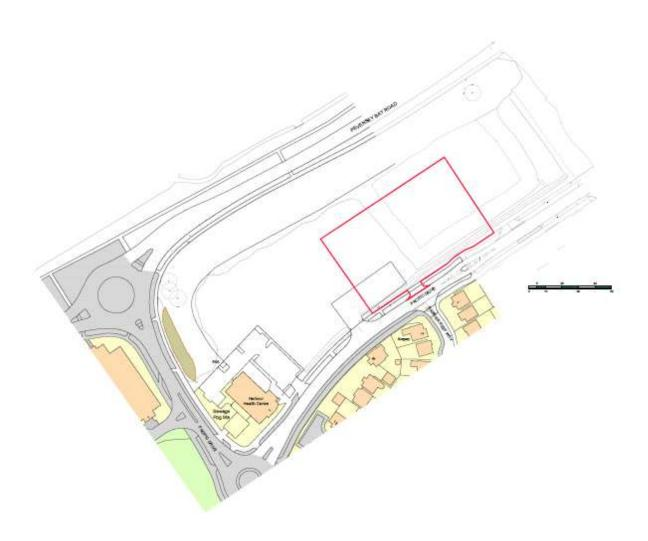




# ID: 220852. Site 7a, Pacific Drive, Eastbourne. LNT Care Developments Ltd.

Proposed Three Storey, 66 Bedroom, Care Home for Older People (Class C2 Use) with Associated New Access (off Pacific Drive), Parking & Landscaping

### Site Location Plan



### Site Layout Drawing



### Floor Plans



#### Front Elevation







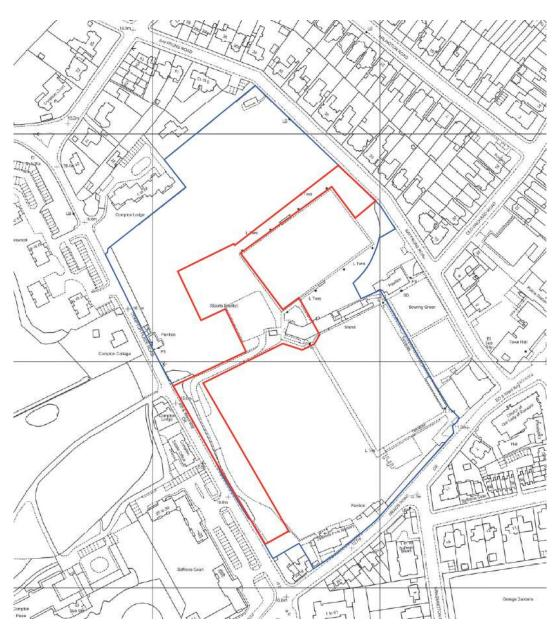
### Site Location Drawing




# 230105 Eastbourne Saffrons Sports Club Compton Place Road

Erection of 3no. covered Padel courts, 1no. open Padel court and extension to existing pavilion with additional car parking

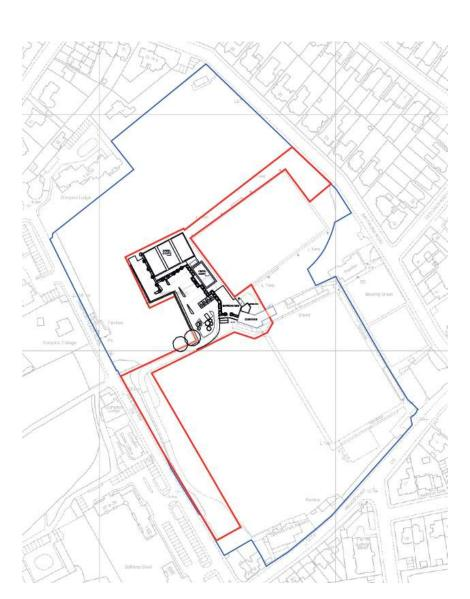
#### Site Location Plan



#### Aerial View of the Site



#### Proposed Site Plan



#### **Overall Site Proposed**



#### **Context Plan**





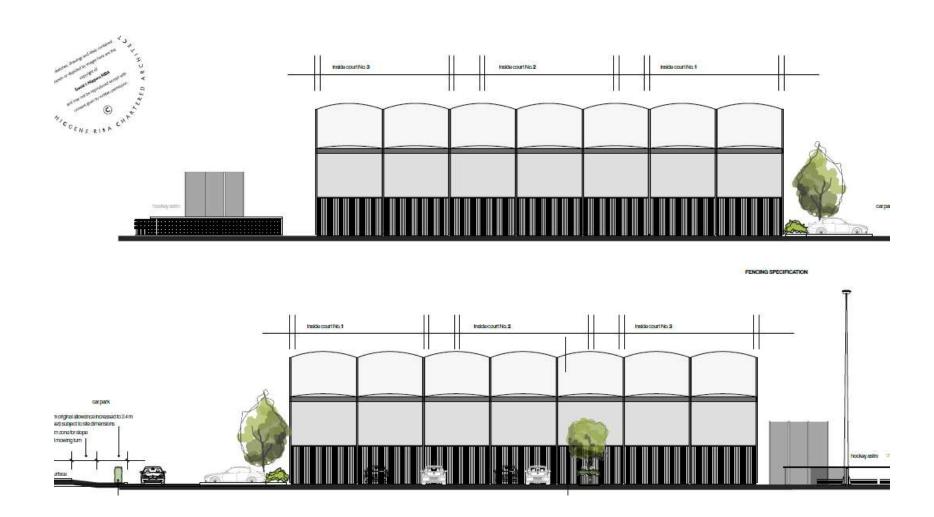




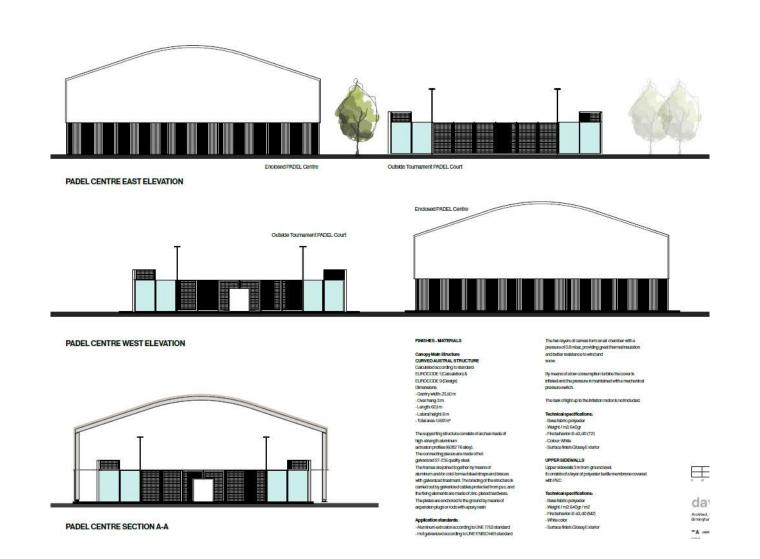
#### CGI image of structure and car park at dusk



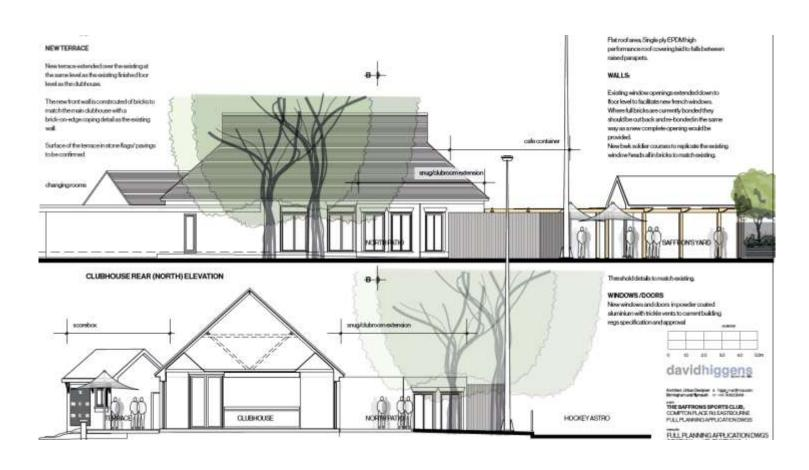
#### Rear and front elevations of covered padel court



## Side elevations of covered padel court and elevations of outdoor padel court



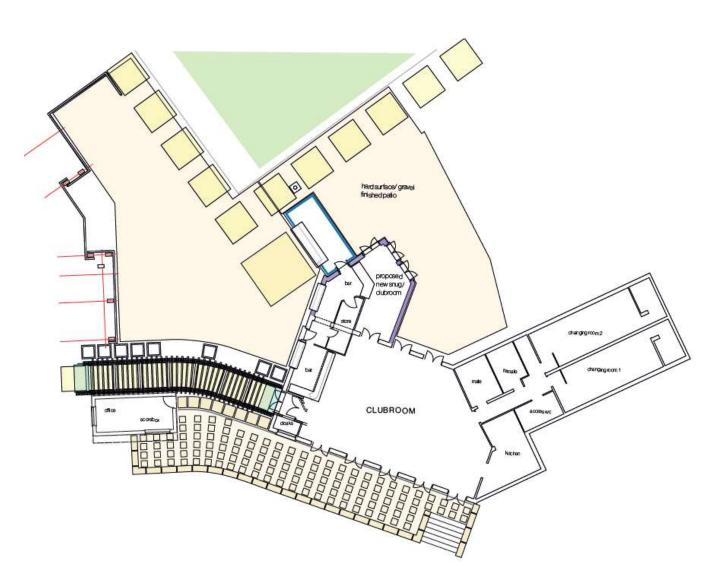
#### Clubhouse and Saffron's Yard



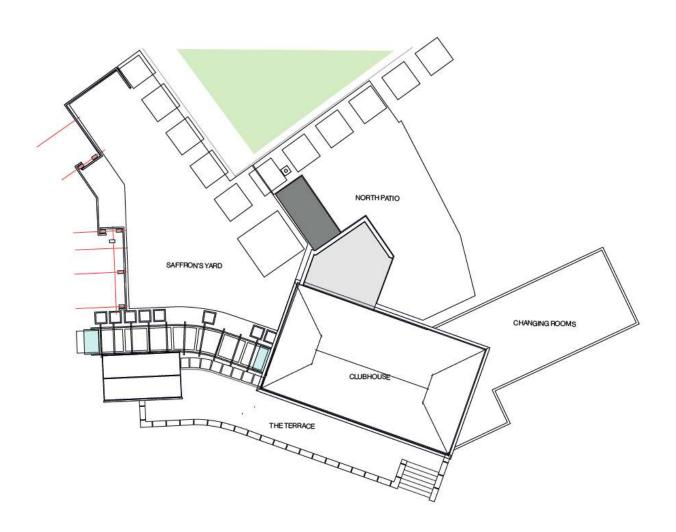
#### Clubhouse and 'Saffrons Yard'



#### Clubhouse Floor Plans



#### Clubhouse Roof Plan



#### **Proposed Illustrative Drawings**



#### Views looking into the site



View from Junction of Dittons Road and Saffrons Road



View from Saffrons Sports Club north boundary on Saffrons Road

#### Views looking into the site



View into the site from junction of Dittons Road and Compton Place Road

View into the site from Saffrons Sports Club north boundary on Compton Place Road

#### Photos of Views into the Site



Saffrons Road Existing Access

**Compton Place Road Access** 

#### Photos of Views into the Site





Views from Meads Road

#### Photos of Views into the Site





View from outside Caffyns Garage

View from outside Our Lady Ransom Church showing Caffyns Garage and Eastbourne Town Hall

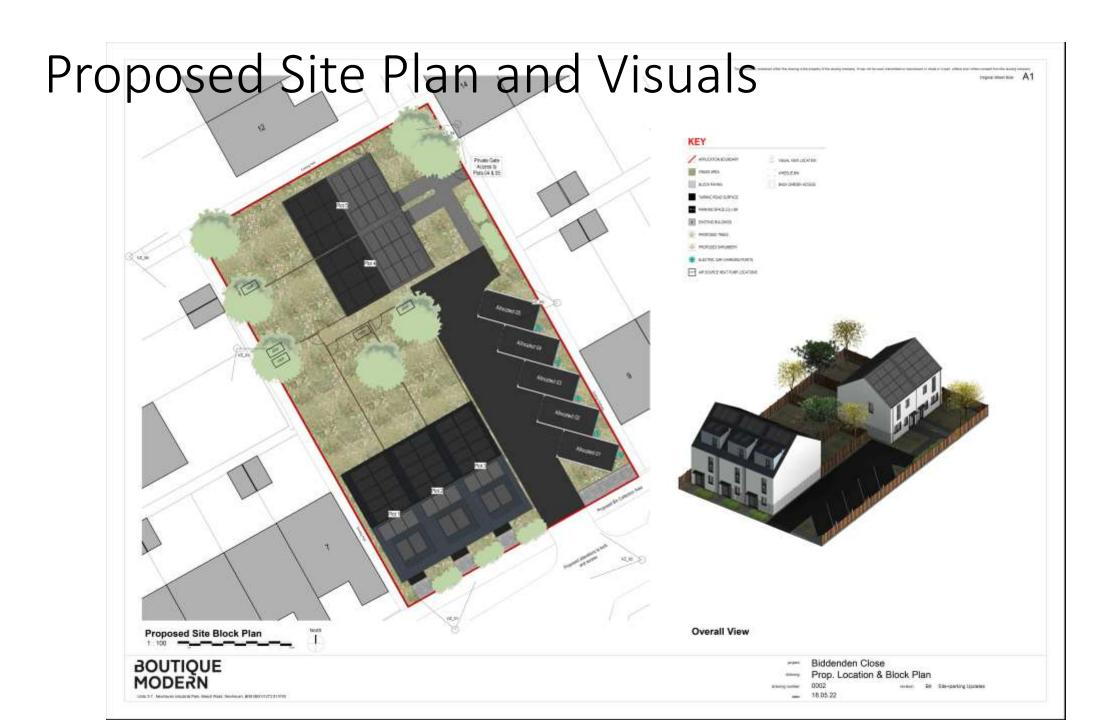
#### 220453 Land off Biddenden Close

Demolition of existing garage blocks and erection of 3no terraced three-bedroom dwellings and 2no semi-detached two-bedroom dwellings together with parking and new site access

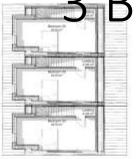


#### Aerial View of Site (garages have since been demolished)





#### 3 Bed Houses (plots 1-3)



Second Floor Plan 3B5P



First Floor Plan 3B5P



Ground Floor Plan 3B5P



MH35 Front Elevation



Rear view 3B5P



Front View 3B5P



MH35 Rear Elevation



Area Schedule (GIA) Name Area

103 m².

103 av.

Plot 04 53 m²

+00 Proposed Materials Key



3B5P Section



- Biddenden Close 3B5P Houses 0101

18.05.22



#### MATERIALS KEY

		<b>PURITY</b>



(E) Non-book to 500 modes.

(§) taghed too fees

(g) no tever pos.







Rear view 2B4P

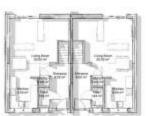


MH24 Front Elevation

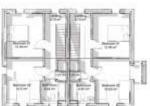
Page 68



MH24 Rear Elevation



Ground Floor Plan 2B4P



Area Schedule (IDA) Name Area Plot 01 100 m²

First Floor Plan 2B4P



Site Section 1

BOUTIQUE MODERN

- Biddenden Close

--- 2B4P House

----- 0100 18,05.22 renew: Bill Revised following planning commente

Site viewed from Biddenden Close (from south)



Frontage development to the east of the site



Site viewed from path to the rear (north) on Appledore Close



#### View towards site from Appledore Close

